

# Created using **RPAS Wilco**®

Operation Name:

Pilot Name:

Pilot Certificate:

Flight Start:

Flight End:

Flight Area (Latitude):

Flight Area (Longitude):

Altitude - Radius:

Airspace:

FIR - Contact:

Weather:

yorks field

January 26, 2023 8:40 AM

January 26, 2023 10:40 AM

51° 11' 36.50" N ( 51.193 )

102° 19' 20.70" W ( -102.322 )

Alt: 600 ft - Rad: 926.0 m ( 0.5 nm)

UNCONTROLLED

CZWG - 204-983-8338

-5.9 Celsius - Snow, Partially cloudy

Please ensure you received all required authorizations prior to flight.

### Disclaimer

This Site Survey was created using RPAS wilco by AIM Robotics. The flight plan contained is intended only for RPAS flights on the date/time and location specified. The user accepts all responsibility for the accuracy and completeness of the information contained.

For the complete Terms & Conditions, see

https://rpaswilco.com/#/tnc

## Included |

Site Survey

Obstacles (if available)

**Nearby Aerodromes** 

Canadian Aviation Regulations

GFA

Aerodrome Supplements

METAR & TAF (if available)

**NOTAMs** 

CFS



# Flight Map

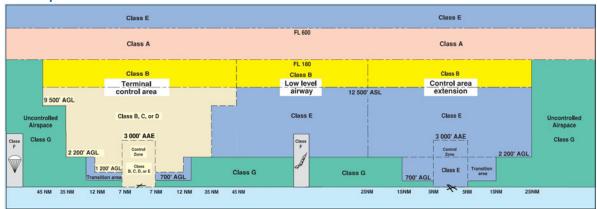


## MAP Details

	Latitude	Longitude
<b>X</b> MODEL	51° 11' 36.50" N ( 51.193 )	102° 19' 20.70" W ( -102.322 )
Pilot	51° 11' 40.10" N ( 51.1945 )	102° 19' 24.30" W ( -102.3234 )



# Airspace Classification



## Overlying Airspaces

Class	Name	Floor	Ceiling
В	Yorkton, SK CAE	12500MSL	18000MSL
E	Yorkton Muni, SK TA	700AGL	12500MSL
В	Yorkton Muni, SK TA	12500MSL	18000MSL
E	Yorkton, SK CAE	2200AGL	12500MSL
В	Yorkton, SK CAE	12500MSL	18000MSL
E	V302 Airway	2200AGL	12500MSL
В	V302 Airway	12500MSL	18000MSL
E	V306 Airway	2200AGL	12500MSL
В	V306 Airway	12500MSL	18000MSL
E	V353 Airway	2200AGL	12500MSL
В	V353 Airway	12500MSL	18000MSL
E	T678 Airway	2200AGL	12500MSL
В	T678 Airway	12500MSL	18000MSL

## Nearest Aerodromes & Distance from Operation

YORKTON REGIONAL (CYQV AERODROME Cert)	Lat: 51.265 Long: 102.461 12.505 KM 6.75 NM
MELVILLE MUNICIPALITY (CJV9 AERODROME Reg)	Lat: 50.941 Long: 102.738 40.391 KM 21.81 NM
CHURCHBRIDGE (CKV6 AERODROME Reg)	Lat: 51.017 Long: 101.817 40.376 KM 21.8 NM
CANORA (CJR7 AERODROME Reg)	Lat: 51.629 Long: 102.45 49.23 KM 26.58 NM

# Weather Information for Mission Day

Summary: Partly cloudy throughout the day with snow in the morning and afternoon.

Condition	Temperature	Feels Like	Precipitation	Visibility	Cloud Coverage	Wind Speed	Humidity
Snow, Partially cloudy	5.9 Celsius	13.3 Celsius	98.0 %	9.5 Km	83.5 %	50.4 kph	86.8 %

## Canadian Aviation Regulations

### Division III — General Operating and Flight Rules

For full listing please visit https://laws-lois.justice.gc.ca/eng/regulations/SOR-96-433/FullText.html#s-901.27

### Visual Line-of-sight

- 901.11 (1) Subject to subsection (2) no pilot shall operate a remotely piloted aircraft system unless the pilot or a visual observer has the aircraft in visual line-of-sight at all times during flight.
- (2) A pilot may operate a remotely piloted aircraft system without the pilot or a visual observer having the aircraft in visual line-of-sight if the operation is conducted in accordance with a special flight operations certificate RPAS issued under section 903.03.

### Procedures

- 901.23 (1) No pilot shall operate a remotely piloted aircraft system unless the following procedures are established:
  - O (a) normal operating procedures, including pre-flight, take-off, launch, approach, landing and recovery procedures; and
  - O (b) emergency procedures, including with respect to
    - (i) a control station failure,
    - (ii) an equipment failure.
    - (iii) a failure of the remotely piloted aircraft,
    - (iv) a loss of the command and control link,
    - (v) a fly-away, and
    - (vi) flight termination.
- (2) If the manufacturer of the remotely piloted aircraft system provides instructions with respect to the topics referred to in paragraphs (1)(a) and (b), the procedures established under subsection (1) shall reflect those instructions.
- (3) No pilot shall conduct the take-off or launch of a remotely piloted aircraft unless the procedures referred to in subsection (1) are reviewed before the flight by, and are immediately available to, each crew member.
- (4) No pilot shall operate a remotely piloted aircraft system unless the operation is conducted in accordance with the procedures referred to in subsection (1).

### Site Survey

901.27 No pilot shall operate a remotely piloted aircraft system unless, before commencing operations, they determine that the site for take-off, launch, landing or recovery is suitable for the proposed operation by conducting a site survey that takes into account the following factors:

- (a) the boundaries of the area of operation;
- (b) the type of airspace and the applicable regulatory requirements;
- (c) the altitudes and routes to be used on the approach to and departure from the area of operation;
- (d) the proximity of manned aircraft operations;
- (e) the proximity of aerodromes, airports and heliports;
- (f) the location and height of obstacles, including wires, masts, buildings, cell phone towers and wind turbines;
- (g) the predominant weather and environmental conditions for the area of operation; and
- (h) the horizontal distances from persons not involved in the operation

### Operations at or in the Vicinity of an Aerodrome, Airport or Heliport

0

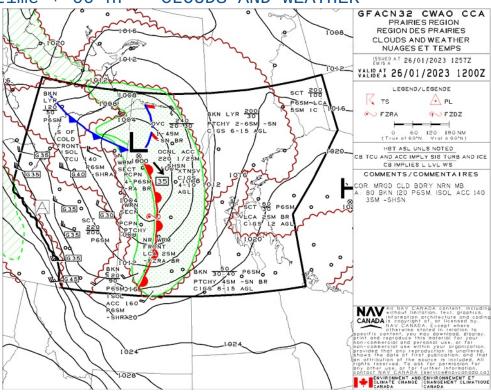
- 901.47 (1) No pilot shall operate a remotely piloted aircraft at or near an aerodrome that is listed in the Canada Flight Supplement or the Water Aerodrome Supplement in a manner that could interfere with an aircraft operating in the established traffic pattern.
- Subject to section 901.73 no pilot shall operate a remotely piloted aircraft at a distance of less than
  - O (a) three nautical miles from the centre of an airport; and
  - O (b) one nautical mile from the centre of a heliport.
- (3) No pilot shall operate a remotely piloted aircraft at a distance of less than three nautical miles from the centre of an aerodrome operated under the authority of the Minister of National Defence unless the operation is conducted in accordance with a special flight operations certificate RPAS issued under section 903 03.

### Records

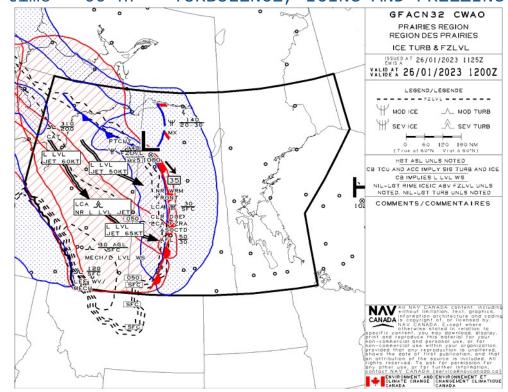
- 901.48 (1) Every owner of a remotely piloted aircraft system shall keep the following records:
  - O (a) a record containing the names of the pilots and other crew members who are involved in each flight and, in respect of the system, the time of each flight or series of flights and
    - (b) a record containing the particulars of any mandatory action and any other maintenance action, modification or repair performed on the system, including
      - (i) the names of the persons who performed them.
      - (ii) the dates they were undertaken,
      - (iii) in the case of a modification, the manufacturer, model and a description of the part or equipment installed to modify the system, and
      - (iv) if applicable any instructions provided to complete the work.
- (2) Every owner of a remotely piloted aircraft system shall ensure that the records referred to in subsection (1) are made available to the Minister on request and are retained for a period of
  - O (a) in the case of the records referred to in paragraph (1)(a), 12 months after the day on which they are created; and
  - O (b) in the case of the records referred to in paragraph (1)(b), 24 months after the day on which they are created.
- (3) Every owner of a remotely piloted aircraft system who transfers ownership of the system to another person shall, at the time of transfer, also deliver to that person all of the records referred to in paragraph (1)(b).



GFA Issue time + 00 hr - CLOUDS AND WEATHER

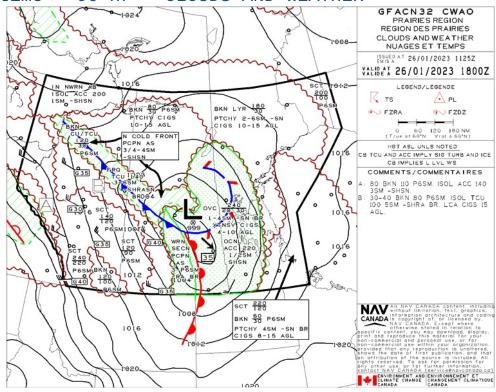


GFA Issue time + 00 hr - TURBULENCE, ICING AND FREEZING LEVEL

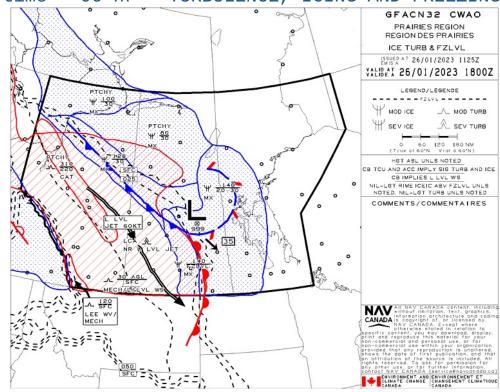




### GFA Issue time + 06 hr - CLOUDS AND WEATHER

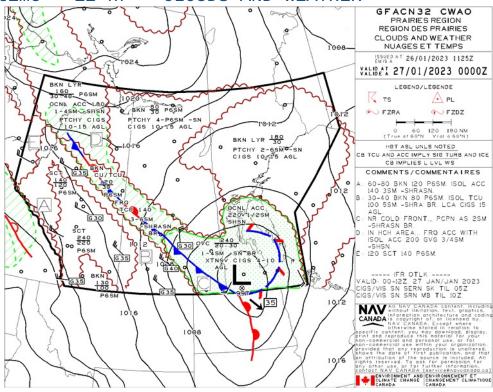


## GFA Issue time + 06 hr - TURBULENCE, ICING AND FREEZING LEVEL

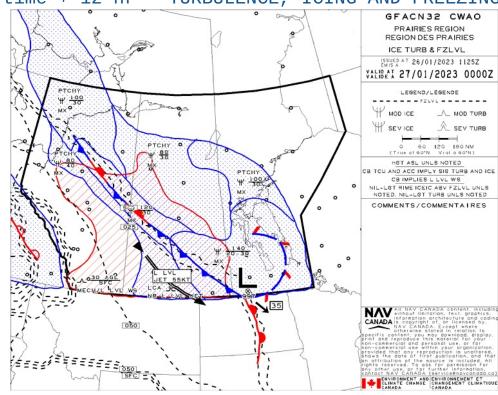




### GFA Issue time + 12 hr - CLOUDS AND WEATHER



## GFA Issue time + 12 hr - TURBULENCE, ICING AND FREEZING LEVEL





# YORKTON REGIONAL - CYQV - Cert

### **METAR**

METAR CYQV 261300 RMK SLP110=	Z AUTO 18012G19KT 9SM	OVC011 M08/M10 A2975
METAR	LOCATION CYQV - YORKTON REGIONAL/SK	DATE - TIME 26 JANUARY 2023 - 1300 UTC
WIND  180 TRUE @ 12  KNOTS  GUSTS  19 KNOTS	VISIBILITY 9 STAT. MILES	RUNWAY VISUAL RANGE
WEATHER	CLOUDINESS OVERCAST 1100 FT	TEMP / DEWPOINT -8 C / -10 C
ALTIMETER 29.75 IN HG	RECENT WEATHER	WIND SHEAR
METAR CYQV 261200 PRESFR SLP144=	OZ AUTO 20009KT 9SM OVO	C015 M07/M10 A2985 RMK
METAR	LOCATION CYQV - YORKTON REGIONAL/SK	DATE - TIME 26 JANUARY 2023 - 1200 UTC
WIND 200 TRUE @ 9 KNOTS	VISIBILITY 9 STAT. MILES	RUNWAY VISUAL RANGE
WEATHER	CLOUDINESS OVERCAST 1500 FT	TEMP / DEWPOINT -7 C / -10 C
ALTIMETER 29.85 IN HG	RECENT WEATHER	WIND SHEAR

METAR CYQV 261100Z AUTO 21009KT 9SM 0VC015 M07/M10 A2992 RMK SLP170=

METAR	LOCATION CYQV - YORKTON REGIONAL/SK	DATE - TIME 26 JANUARY 2023 - 1100 UTC
WIND 210 TRUE @ 9 KNOTS	VISIBILITY 9 STAT. MILES	RUNWAY VISUAL RANGE
WEATHER	CLOUDINESS OVERCAST 1500 FT	TEMP / DEWPOINT -7 C / -10 C
ALTIMETER 29.92 IN HG	RECENT WEATHER	WIND SHEAR

- Q) CZWG/QCAAS/IV/B/AE/000/999/5116N10228W070 A) CYQV B) 2211221440 C) 2302102359 E) REGINA RDO REMOTE COM OUT ET (RCO) 296.6MHZ AT YORKTON U/S)

### (G0033/23 NOTAMR G2417/22

- (G0033/23 NOTAMR G2417/22
  Q) CZXX/QDCCH/IV/NBO/E/000/999/5518N09358W999
  A) CZWG CZYZ B) 230111838 C) 2304121800EST
  E) A ACFT, REGARD ESS OF THE STATE OF REGISTRY, DIRECT Y OR INDIRECT Y OWNED, CHARTERED, EASED, OPERATED OR OTHERWISE CONTRO ED BY A PERSON CONNECTED WITH EITHER THE RUSSIAN FEDERATION OR OF BE ARUS OR BY A CORPORATION OR ENTITY THAT IS INCORPORATED OR FORMED UNDER THE AWS OF THE RUSSIAN FEDERATION OR BE ARUS, AND A OPERATORS HO DING AN AIR OPERATOR CERTIFICATE (AOC) ISSUED BY RUSSIAN FEDERATION AND/OR BE ARUSIAN AUTHORITIES ARE PROHIBITED TO ENTER, EXIT OR OVERFY CANADA'S TERRITORIA AIRSPACE (INC UDING F T WITHIN 12NM OF CANADA'S COASTS).
  EXCEPTIONS PERMITTED FOR ACFT EXPERIENCING INF IGHT EMERG.
- AUTH OBTAINED PRIOR TO 27 FEB 2022 FOR ACFT AND OPS SUBJECT TO THIS NOTAM ARE REVOKED.

HUMANITARIAN, SAR, MEDEVAC AND ANY OTHER F T SEEKING AN EXCEPTION HUMANITAKIAN, SAK, MEDEVAC AND ANY OTHER F I SEEKING AN EXCEPTIC TO THIS RESTRICTION MUST RECEIVE AUTH GRANTED AFTER 27 FEB 2022 FM THE MINISTER OF TRANSPORT TO OPERATE IN CANADA'S TERRITORIA AIRSPACE. AFFECTED ACFT WISHING TO OBTAIN SUCH AN AUTH OR C R INTO CANADA'S TERRITORIA AIRSPACE MAY APP Y TO THE MINISTER OF TRANSPORT AT 1-877-992-6853 OR 1-613-992-6853 OR BY EMAI AT OPERATIONS.AVIATION(AT)TC.GC.CA.)

### (A2212/23 NOTAMR A2205/23

- Q) CZWG/QFAXX/IV/NB0/A/000/999/5116N10228W005 A) CYQV B) 2301251417 C) 2301261417
- E) RSC 04/22 10 PCT COMPACTED SNOW. VA ID JAN 25 1411 JAN 26 1411.

RSC 13/31 90 PCT 3/4IN DRY SNOW ON TOP OF COMPACTED SNOW AND 10 PCT COMPACTED SNOW/GRAVE MIX. WORING ON C EANING 13-31 FIRST THING THIS MORNING . VA ID JAN 25 1412 - JAN 26 1413.

ADDN NON-GRF/TA PA INFO:

CRET 04 NR/NR/NR.

CRFI 22 NR/NR/NR. CRFI 13 NR/NR/NR.

CRFI 31 NR/NR/NR.

RMK: TWY RAVO HAS 80 PCT DRY SMOW COVERAGE 1/21NCH TO 1 INCH DEEP C EARING SNOW ON BRAVO FIRST THING

RMK: APN



## MELVILLE MUNICIPALITY - CJV9 - Req

### NOTAM

### (G0033/23 NOTAMR G2417/22

- (G0033/23 NOTAMR G2417/22
  Q) CZXX/QDECH/IV/NBO/E/000/999/5518N09358W999
  A) CZWG CZYZ B) 230111838 C) 2304121800EST
  E) A ACFT, REGARD ESS OF THE STATE OF REGISTRY, DIRECT Y OR INDIRECT Y OWNED, CHARTERED, EASED, OPERATED OR OTHERWISE CONTRO ED BY A PERSON CONNECTED WITH EITHER THE RUSSIAN FEDERATION OR OF BE ARUS OR BY A CORPORATION OR ENTITY THAT IS INCORPORATED OR FORMED UNDER THE AWS OF THE RUSSIAN FEDERATION OR BE ARUS, AND A OPERATORS HO DING AN AIR OPERATOR CERTIFICATE (AOC) ISSUED BY RUSSIAN FEDERATION AND/OR BE ARUSIAN AUTHORITIES ARE PROHIBITED TO ENTER, EXIT OR OVERF Y CANADA'S TERRITORIA AIRSPACE (INC UDING F T WITHIN 12NM OF CANADA'S COASTS).
  EXCEPTIONS PERMITTED FOR ACFT EXPERIENCING INF IGHT EMERG.
- AUTH OBTAINED PRIOR TO 27 FEB 2022 FOR ACFT AND OPS SUBJECT TO THIS NOTAM ARE REVOKED.

HUMANITARIAN, SAR, MEDEVAC AND ANY OTHER F T SEEKING AN EXCEPTION HUMANITAKLAN, SAK, MEDEVAC AND ANY OTHEK F I SEEKING AN EXCEPTI TO THIS RESTRICTION MUST RECEIVE AUTH GRANTED AFTER 27 FEB 2022 FM THE MINISTER OF TRANSPORT TO OPERATE IN CANADA'S TERRITORIA AIRSPACE. AFFECTED ACFT WISHING TO OBTAIN SUCH AN AUTH OR C R INTO CANADA'S TERRITORIA AIRSPACE MAY APP Y TO THE MINISTER OF TRANSPORT AT 1-877-992-6853 OR 1-613-992-6853 OR BY EMAI AT OPERATIONS.AVIATION(AT)TC.GC.CA.)

### (M3218/22 NOTAMR M2344/22

- Q) CZWG/QCAAS/IV/B/AE/000/999/5116N10228W070 A) CYQV B) 2211221440 C) 2302102359
- E) REGINA RDO REMOTE COM OUT ET (RCO) 296.6MHZ AT YORKTON U/S)



## CHURCHBRIDGE - CKV6 - Reg

### NOTAM

### (G0033/23 NOTAMR G2417/22

- (G0033/23 NOTAMR G2417/22
  Q) CZXX/QDECH/IV/NBO/E/000/999/5518N09358W999
  A) CZWG CZYZ B) 230111838 C) 2304121800EST
  E) A ACFT, REGARD ESS OF THE STATE OF REGISTRY, DIRECT Y OR INDIRECT Y OWNED, CHARTERED, EASED, OPERATED OR OTHERWISE CONTRO ED BY A PERSON CONNECTED WITH EITHER THE RUSSIAN FEDERATION OR OF BE ARUS OR BY A CORPORATION OR ENTITY THAT IS INCORPORATED OR FORMED UNDER THE AWS OF THE RUSSIAN FEDERATION OR BE ARUS, AND A OPERATORS HO DING AN AIR OPERATOR CERTIFICATE (AOC) ISSUED BY RUSSIAN FEDERATION AND/OR BE ARUSIAN AUTHORITIES ARE PROHIBITED TO ENTER, EXIT OR OVERF Y CANADA'S TERRITORIA AIRSPACE (INC UDING F T WITHIN 12NM OF CANADA'S COASTS).
  EXCEPTIONS PERMITTED FOR ACFT EXPERIENCING INF IGHT EMERG.
- AUTH OBTAINED PRIOR TO 27 FEB 2022 FOR ACFT AND OPS SUBJECT TO THIS NOTAM ARE REVOKED.

HUMANITARIAN, SAR, MEDEVAC AND ANY OTHER F T SEEKING AN EXCEPTION HUMANITAKLAN, SAK, MEDEVAC AND ANY OTHEK F I SEEKING AN EXCEPTI TO THIS RESTRICTION MUST RECEIVE AUTH GRANTED AFTER 27 FEB 2022 FM THE MINISTER OF TRANSPORT TO OPERATE IN CANADA'S TERRITORIA AIRSPACE. AFFECTED ACFT WISHING TO OBTAIN SUCH AN AUTH OR C R INTO CANADA'S TERRITORIA AIRSPACE MAY APP Y TO THE MINISTER OF TRANSPORT AT 1-877-992-6853 OR 1-613-992-6853 OR BY EMAI AT OPERATIONS.AVIATION(AT)TC.GC.CA.)

### (M3218/22 NOTAMR M2344/22

- Q) CZWG/QCAAS/IV/B/AE/000/999/5116N10228W070 A) CYQV B) 2211221440 C) 2302102359
- E) REGINA RDO REMOTE COM OUT ET (RCO) 296.6MHZ AT YORKTON U/S)



### CANORA - CJR7 - Reg

### NOTAM

(J8796/22 NOTAMN

- Q) CZWG/QFAAW/IV/NBO/A/000/999/5138N10227W005 A) CXXX B) 2301010000 C) PERM E) CJR7 CANORA

AMEND PUB ICATIONS: AD PERMANENT Y C OSED)

- (G0033/23 NOTAMR G2417/22 Q) CZXX/QOECH/IV/NBO/E/000/999/5518N09358W999
- Q) CZXX/QDCCH/IV/NBO/E/000/999/5518N09358W999
  A) CZWG CZYZ B) 2301111838 C) 2304121800EST
  E) A ACFT, REGARD ESS OF THE STATE OF REGISTRY, DIRECT Y OR INDIRECT Y OWNED, CHARTERED, EASED, OPERATED OR OTHERWISE
  CONTRO ED BY A PERSON CONNECTED WITH EITHER THE RUSSIAN
  FEDERATION OR OF BE ARUS OR BY A CORPORATION OR ENTITY THAT IS
  INCORPORATED OR FORMED UNDER THE AWS OF THE RUSSIAN FEDERATION
  OR BE ARUS, AND A OPERATORS HO DING AN AIR OPERATOR CERTIFICATE
  (ACC) ISSUED BY RUSSIAN FEDERATION AND/OR BE ARUSIAN AUTHORITIES
  ARE PROHIBITED TO ENTER, EXIT OR OVERF Y CANADA'S TERRITORIA
  AIRSPACE (INC UDING F T WITHIN 12NM OF CANADA'S COASTS).
  EXCEPTIONS PERMITTED FOR ACFT EXPERIENCING INF 16HT EMERG. EXCEPTIONS PERMITTED FOR ACFT EXPERIENCING INF IGHT EMERG.
- AUTH OBTAINED PRIOR TO 27 FEB 2022 FOR ACFT AND OPS SUBJECT

HUMANITARIAN, SAR, MEDEVAC AND ANY OTHER F T SEEKING AN EXCEPTION TO THIS RESTRICTION MUST RECEIVE AUTH GRANTED AFTER 27 FEB 2022
FM THE MINISTER OF TRANSPORT TO OPERATE IN CANADA'S TERRITORIA AIRSPACE. AFFECTED ACFT WISHING TO OBTAIN SUCH AN AUTH OR C R INTO CANADA'S TERRITORIA AIRSPACE MAY APP Y TO THE MINISTER OF TRANSPORT AT 1-877-992-6853 OR 1-613-992-6853 OR BY EMAI AT OPERATIONS.AVIATION(AT)TC.GC.CA.)

- (M3218/22 NOTAMR M2344/22 Q) CZWG/QCAAS/IV/B/AE/000/999/5116N10228W070
- A) CYQV B) 2211221440 C) 2302102359 E) REGINA RDO REMOTE COM OUT ET (RCO) 296.6MHZ AT YORKTON U/S)

NAV

VOR/DME

YORKTON R	REGIONAL SK	CYQV
REF	N51 15 53 W102 27 41 2.8N 7°E (2018) UTC-6 Elev 1635' A5006 LO2 HI4 CAP	CI'E' 5NM TO VE
OPR	City 306-786-1730 Cert	3300
PF c	A-1 C-2,3,4,5,6	X
FLT PLN FIC WX	Edmonton 866-WXBRIEF (Toll free within Canada) or 866-541-4102 (Toll free within Canada & USA) METAR AUTO H24 (See COMM) TAF 12-06Z, issue times: 12, 18, 00Z. WXCam	2 B B A A A A A A A A A A A A A A A A A
FUEL OIL S PVT ADV	All 1,2,3,4,5,6	
RWY DATA RWY CERT TWY CERT RCR	Rwy 13/31 AGN II Twy B II	ASPH, first 600° Rwy 13 ASPH  786-3345 3hr PN cost recovery Rwy 13/31
LIGHTING	04-AD(TE ME), 22-AD(TE ME), 13-(TE	ME), 31-(TE ME) ARCAL-119.65 type K
RCO MF PAL AWOS	Regina rdo 119.65 296.6 (RAAS) 12- (bcst) Regina rdo 12-04Z O/T tfc 119.65 296. Winnipeg Ctr 132.525 128.725	04Z Edmonton rdo 123.475 (FISE) 126.7 6 5NM 4600 ASL (CAR 602.98)

YQV 115.8 Ch 105 N51 15 51 W102 28 07 (1675')







MELVILLE MUNI SK CJV9

MELVILLE IN	IUNI SK	CJV9
REF	N50 56 29 W102 44 16 1.5E 8°E (2013) UTC-6 Elev 1800' A5006 LO2	ELEV 1800
OPR	City 306-730-8424 Fax 306-728-5832 Reg	
PF	C-2,3,4,5	1000
FLT PLN FIC	Edmonton 866-WXBRIEF (Toll free within Canada) or 866-541-4102 (Toll free within Canada & USA)	2500 E
SERVICES S	6	3300
RWY DATA RCR	Rwy 10(105°)/28(285°) 2600x75 ASPH Opr	
LIGHTING	10-(TE LO), 28-(TE LO) ARCAL-123	3.2 type J
COMM	tfc 123.2 5NM 4800 ASI	RPAS



















### CHURCHBRIDGE SK

CKV6

DOL 3K	CKVE
N51 01 W101 49 7.2NNE 7°E (2015) UTC-6 Elev 1745' A5006	ELEV 1745 Q ( ) ( ) ( ) C
Rural Municipality of Churchbridge 306-896-2522 Fax 306-896-2743 Reg PPR	ADOUS SAME
C-1 D-2,3,4,5,6	and the second
Edmonton 866-WXBRIEF (Toll free within Canada) or 866-541-4102 (Toll free within Canada & USA)	3300
5	2 3 3 5 5 5 5
Rwy 17(173°)/35(353°) 2450x75 turf Opr or W. Waldherr 306-896-2994. Ltd	win maint, snow cleared on req.
tfc 123.2 5NM 4800 ASL	RPAS C
Rgt hand circuits Rwy 35 (CAR 602.96).	WILCO
	N51 01 W101 49 7.2NNE 7°E (2015) UTC-6 Elev 1745′ A5006  Rural Municipality of Churchbridge 306-896-2522 Fax 306-896-2743 Reg PPR C-1 D-2,3,4,5,6  Edmonton 866-WXBRIEF (Toll free within Canada) or 866-541-4102 (Toll free within Canada & USA)  5  Rwy 17(173°)/35(353°) 2450x75 turf Opr or W. Waldherr 306-896-2994. Ltd



















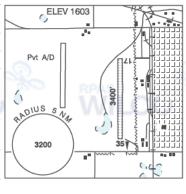
CJR7

### OAGICATOTIETTAI

CANORA SK	K
REF	N51 37 44 W102 27 00 Adj W 8°E (2012) UTC-6 Elev 1603' A5006
OPR	Town 306-563-5773 Reg
PF	C-1,2,4,5
FLT PLN FIC	Edmonton 866-WXBRIEF (Toll free within Canada) or 866-541-4102 (Toll free within Canada & USA)
RWY DATA RCR	Rwy 17(173°)/35(353°) 3400x150 turf Opr No win maint
СОММ	

tfc 123.2 5NM 4700 ASL

15' trees at thid Rwy 17. 35' p-line 625' S of Rwy 35. Pvt A/D 1W.





ATF

CAUTION















